



2202

Beckingham

Councillors:

Property count: 1123

Electorate Status: Balanced

Electorate Target:

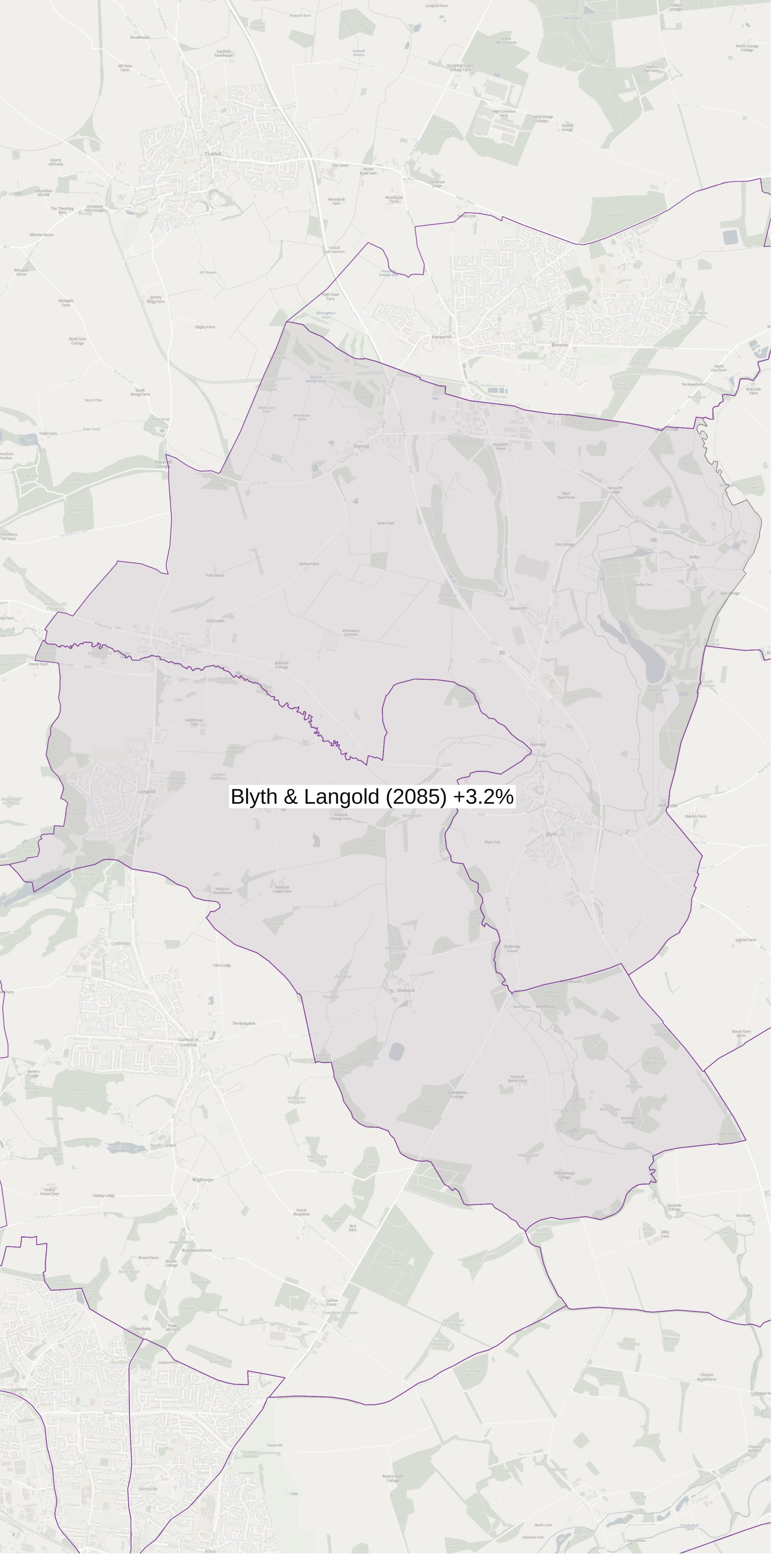
Total Electorate:

Date/Time 1819 - 2223
Submitted: 16/04/2024 12:39

Polling stations:

The Recreation Room,
The Green, Beckingham,
DN10 4NL

Walkeringham Village Hall, Stockwith Road, Walkeringham, DN10 4JF





Blyth & Langold

Councillors: 2
Property count: 2206

Total Electorate: 4170

Cllr electorate: 2085

Electorate Status: Balanced

Electorate Target:

Date/Time 1819 - 2223

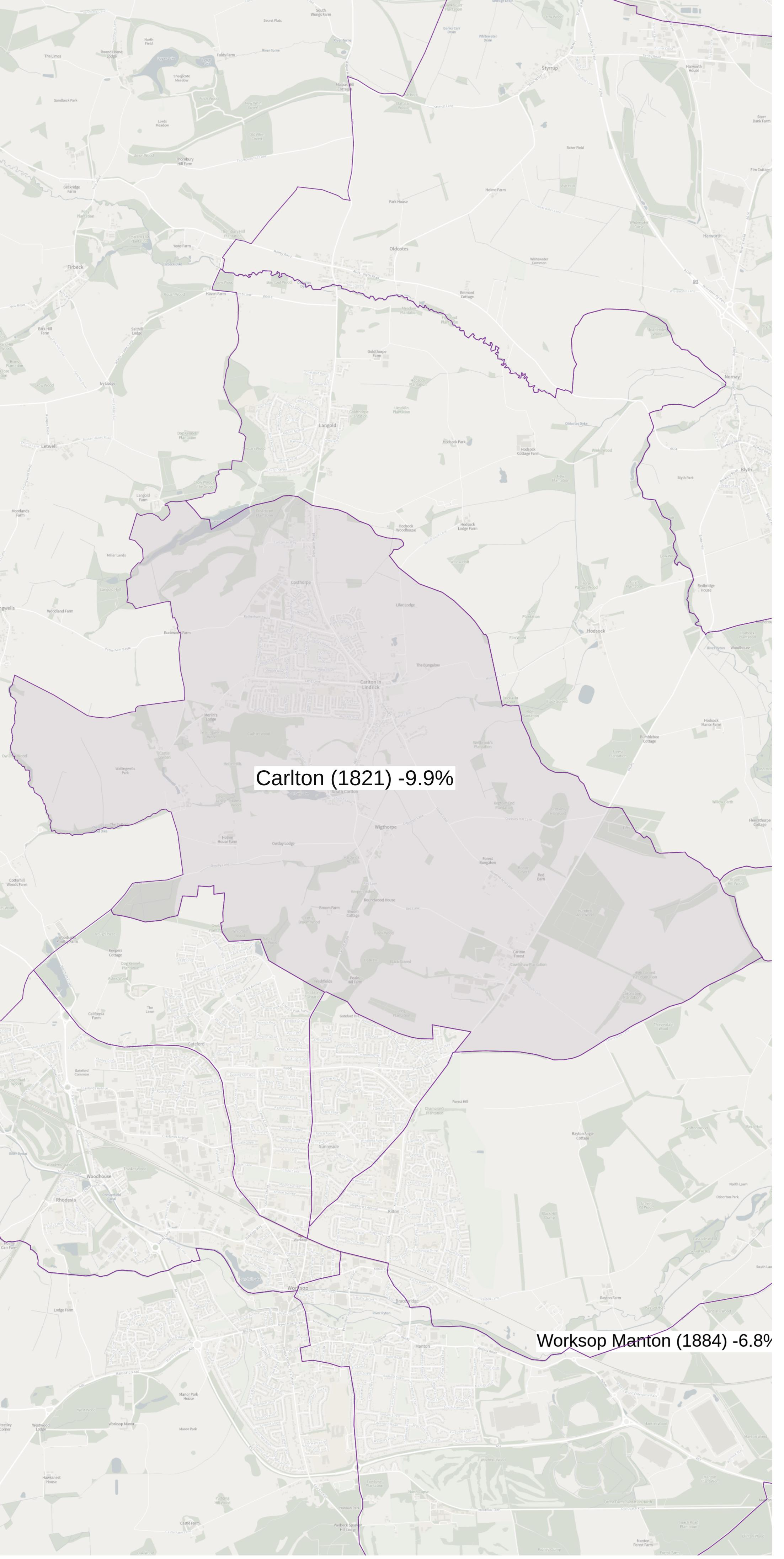
Submitted: 16/04/2024 12:39

Polling stations:

Barnby Memorial Hall,
High Street, Blyth,
Worksop, S81 8EW
Styrrup Village Hall, Serlby
Road, Styrrup, Doncaster,
DN11 8LT
Oldcotes Village Hall,
Maltby Road, Oldcotes,
Worksop, S81 8JN
Barnby Memorial Hall,
High Street, Blyth,
Worksop, S81 8EW
Langold Village Hall Committee Room,

Markham Road, Langold,

Worksop, S81 9SW





Carlton

Councillors: 3

Property count: 2832

Property count: 2832
Total Electorate: 5463

Cllr electorate: 1821

Electorate Status: Balanced

Electorate Target:

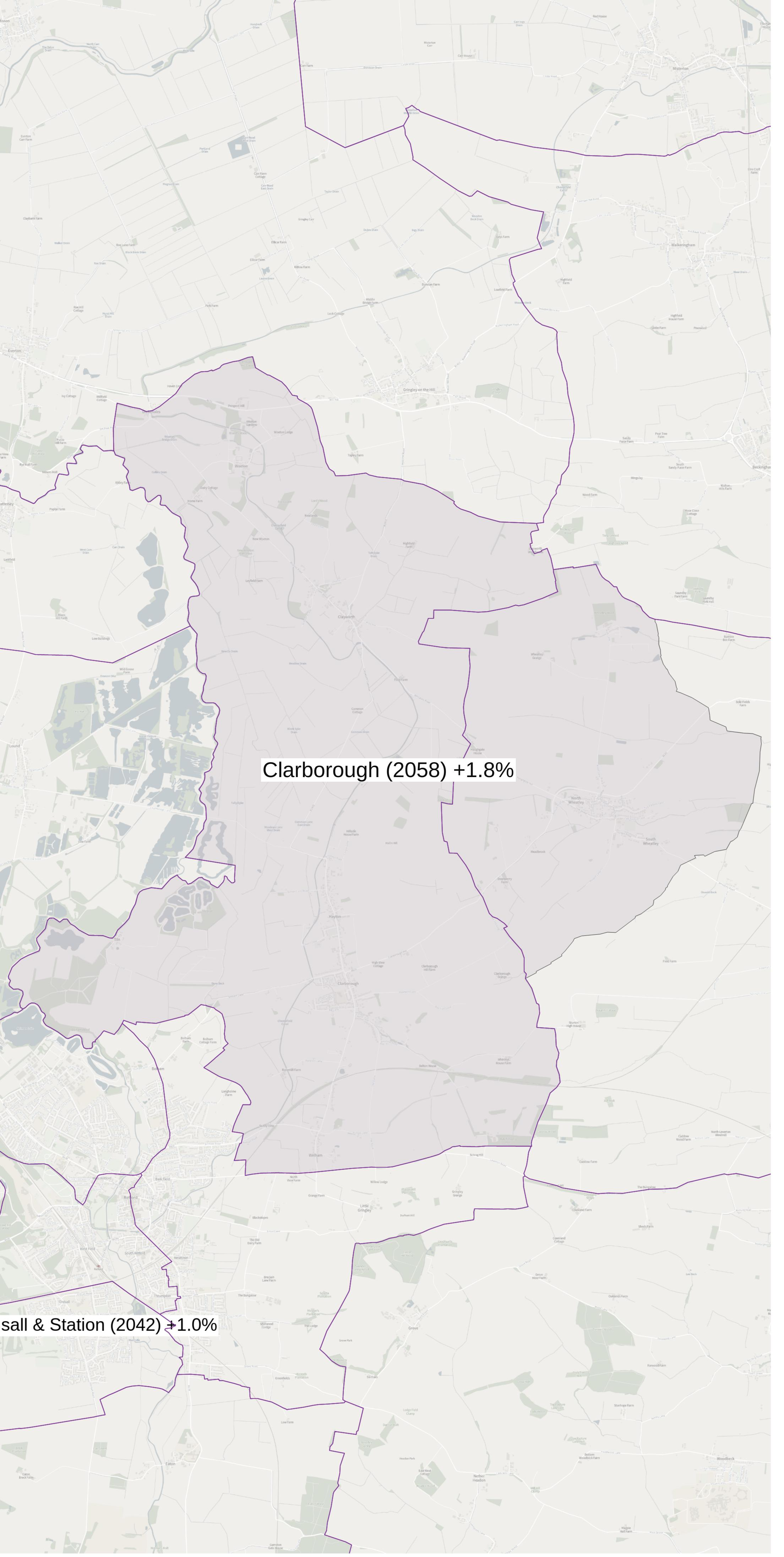
Date/Time **1819 - 2223**

Submitted: 16/04/2024 12:39

Polling stations:

Cleveland Close
Community Centre,
Cleveland Close, Carltonin-Lindrick, Worksop, S81
9BG

Methodist Church and
Centre, High Road,
Carlton-in-Lindrick,
Worksop, S81 9EF
Carlton Youth Centre,
Lawn Road, Costhorpe,
Worksop, S81 9RJ
Carlton in Lindrick Civic
Centre, Long Lane,
Carlton-in-Lindrick,
Worksop, S81 9AP





Clarborough

Councillors: 1

Property count: 1156

Total Electorate: 2058

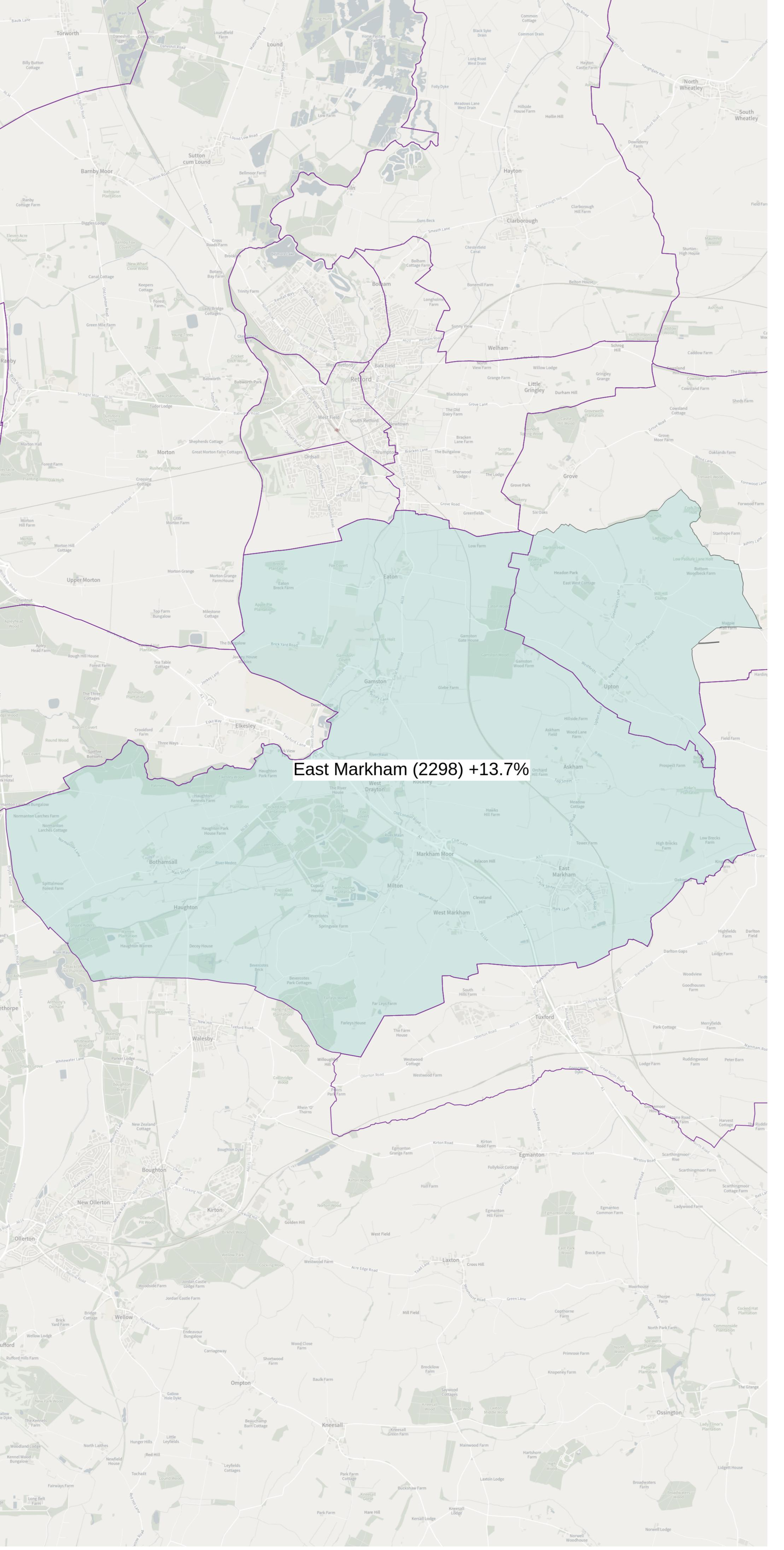
Electorate Status: Balanced

Electorate Target:

Date/Time 1819 - 2223
Submitted: 16/04/2024 12:39

Polling stations:

North and South Wheatley
Village Hall, Sturton Road,
South Wheatley, DN22 9DH
Hayton Village Hall, 2
Church Lane, Hayton,
Retford, DN22 9LD
Clarborough Village Hall,
Main Street, Clarborough,
Retford, DN22 9LN
Clayworth Memorial Hall,
Town Street, Clayworth,
Retford, DN22 9AB





East Markham

Councillors:

Property count:

1256

Total Electorate:

2298

Electorate Status:

Unbalanced (2273)

Electorate Target:

Date/Time

1819 - 2223

Submitted: 16/04/2024 12:39

Polling stations:

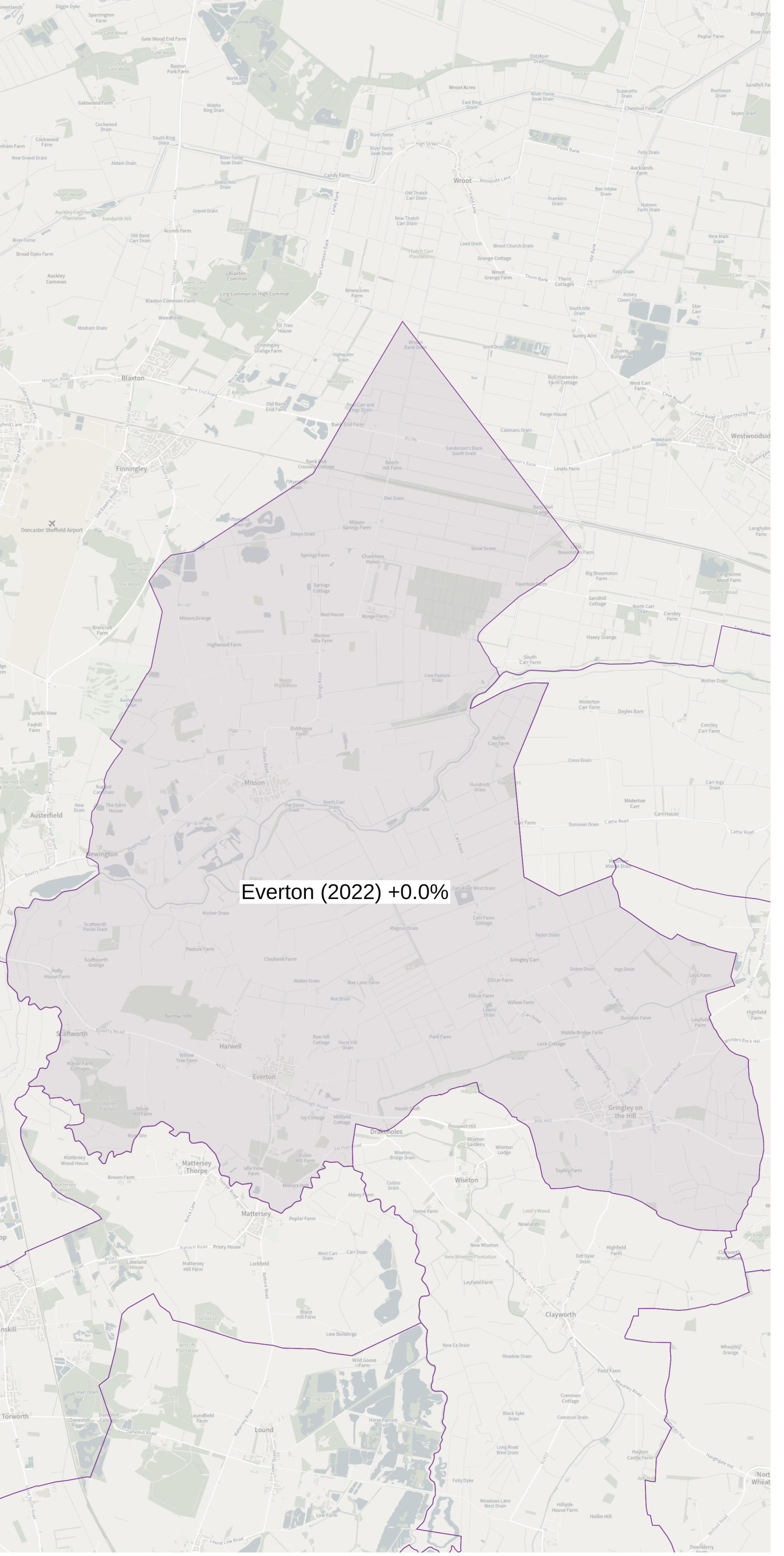
East Markham Village Hall, Lincoln Road, East Markham, Newark, NG22 0SS

Headon-cum-Upton Village Hall, Church Street, Headon, Retford, DN22 **ORD**

Bothamsall Village Hall, Main Street, Retford, DN22 8DW

Markham Moor Inn, Old **Great North Road, DN22** 0QU

Askham Parish Room, Top Street, Askham, Newark, NG22 0RP **Outbuilding at Rear of** Manor Farm, Main Street, Milton, Newark, NG22 0PP **Bothamsall Village Hall,** Main Street, Retford, DN22 8DW





Everton

Councillors: 1

Property count: 1132
Total Electorate: 2022

Electorate Status: Balanced

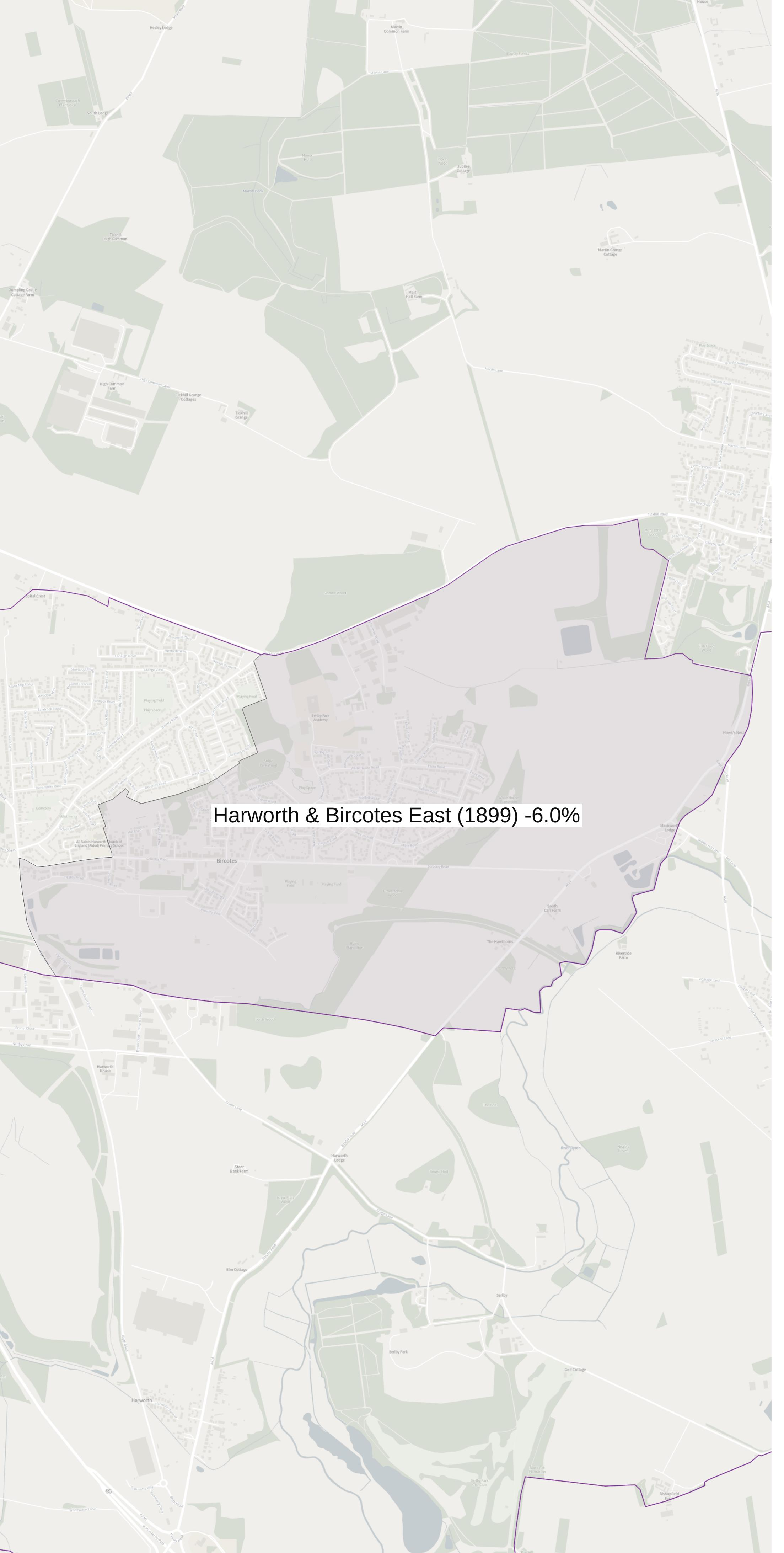
Electorate Target:

Date/Time 1819 - 2223
Submitted: 16/04/2024 12:39

Polling stations:

Gringley Community
Centre, Westwells Lane,
Gringley on the Hill,
Doncaster, DN10 4RG
Misson Community
Centre, Vicar Lane,
Misson, Doncaster, DN10
6EG

Everton Village Hall, High Street, Everton, Doncaster, DN10 5BB





Harworth & Bircotes East

Councillors: 2
Property count: 1893

Total Electorate: 3798

Cllr electorate: 1899

Electorate Status: Balanced

Electorate Target:

Date/Time 1819 - 2223

Submitted: 16/04/2024 12:39

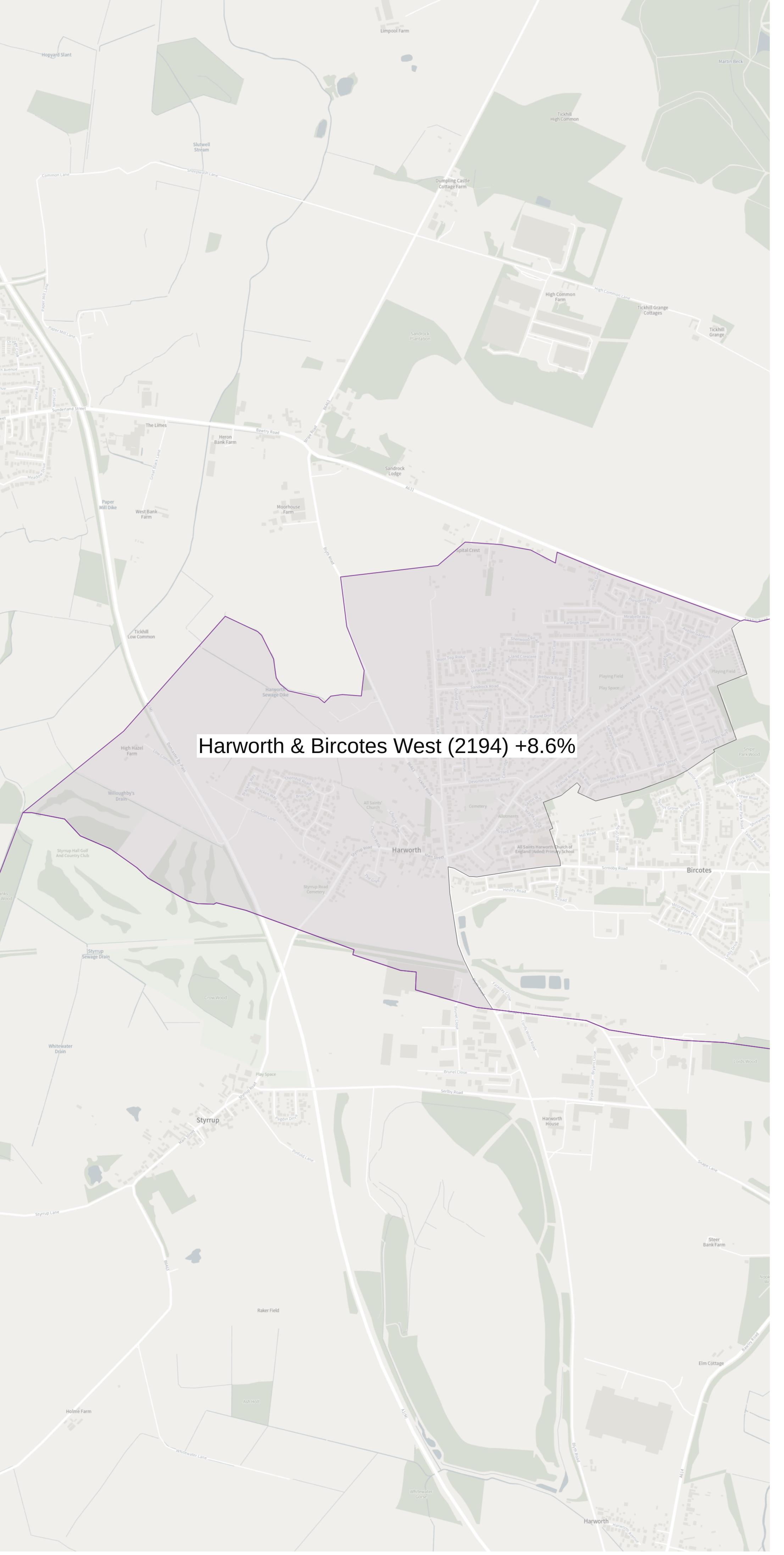
Polling stations:

Harworth and Bircotes
Town Hall, Scrooby Road,

DN11 8JP

Harworth Methodist
Church Hall, 6 Waterslack
Road, Bircotes, Doncaster,

DN11 8DW





Harworth & Bircotes West

Councillors: 2

Property count: 2536

Total Electorate: 4388

Cllr electorate: 2194

Electorate Status: Balanced

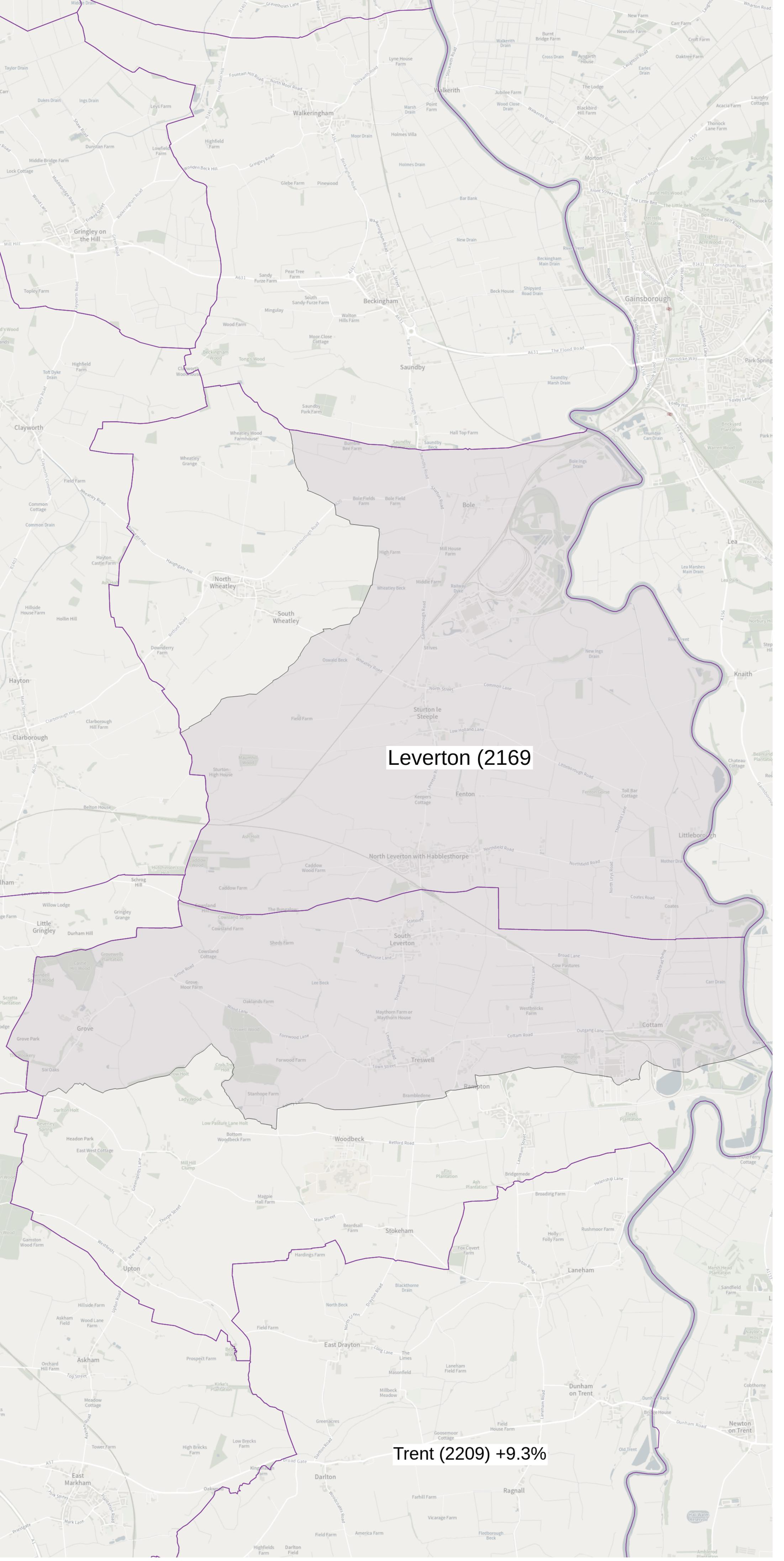
Electorate Target:

Date/Time 1819 - 2223

Submitted: 16/04/2024 12:39

Polling stations:

All Saints Church Hall,
Main Street, Harworth,
Doncaster, DN11 8LE
Devonshire Road
Community Centre, 2
Devonshire Road,
Harworth, Doncaster, DN11
8JF





Leverton

Councillors:

Property count: 1231

Total Electorate: 2169

Electorate Status: Balanced

Electorate Target:

Date/Time 1819 - 2223

Submitted: 16/04/2024 12:39

Polling stations:

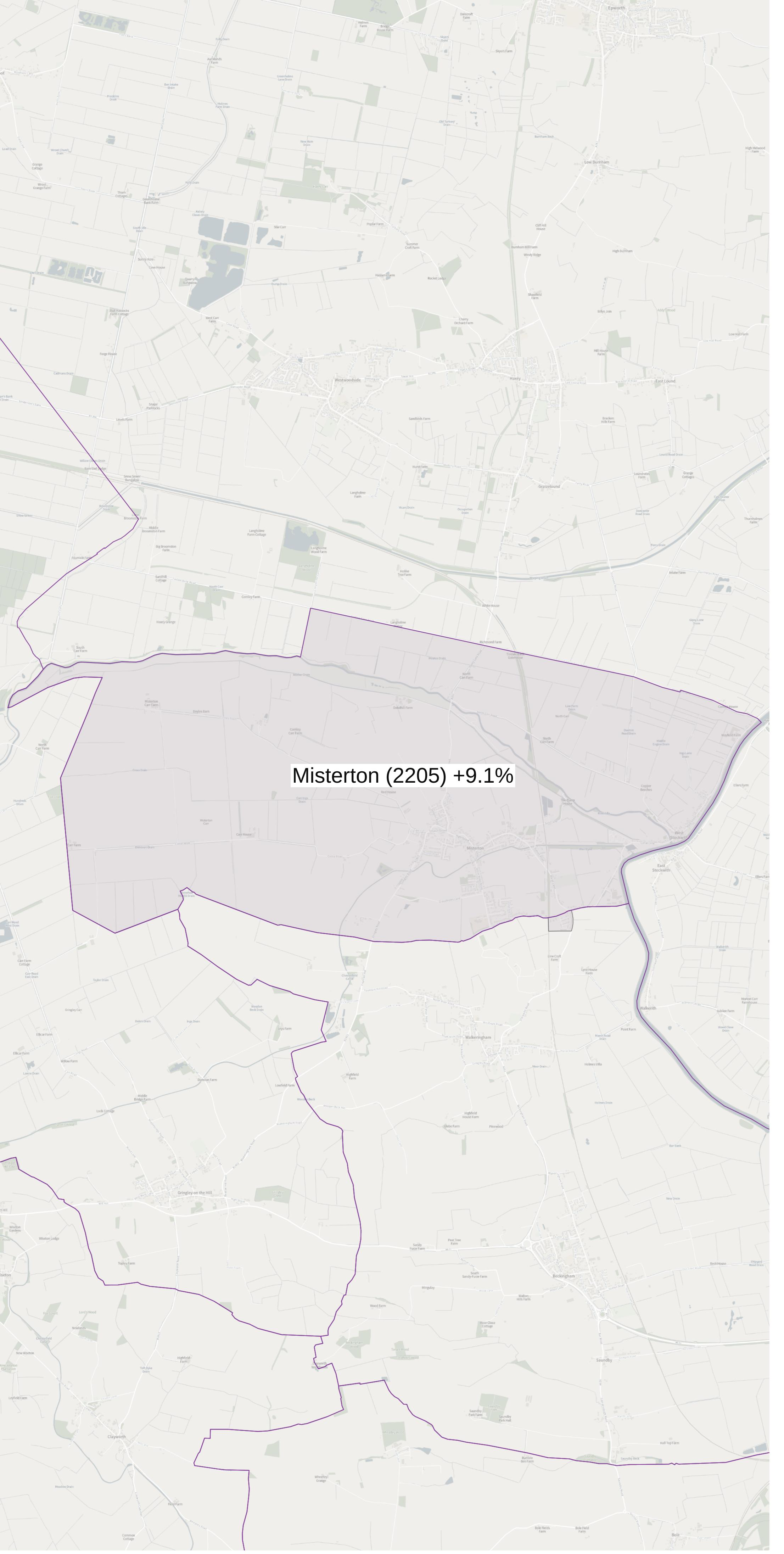
Bole School Room, Ducie Lane, Bole, Retford, DN22 9EY

Treswell Village Hall, Main Street, Treswell, Retford, DN22 0EG

South Leverton Memorial Institute, Town Street, Retford, DN22 0BT

North Leverton Methodist Church, Sturton Road, North Leverton, Retford, DN22 0AB

Sturton Hall and
Conference Centre,
Brickings Way, Sturton-leSteeple, Retford, DN22
9HY





Misterton

Councillors: 1

Property count: 1253

Total Electorate: 2205

Electorate Status: Balanced

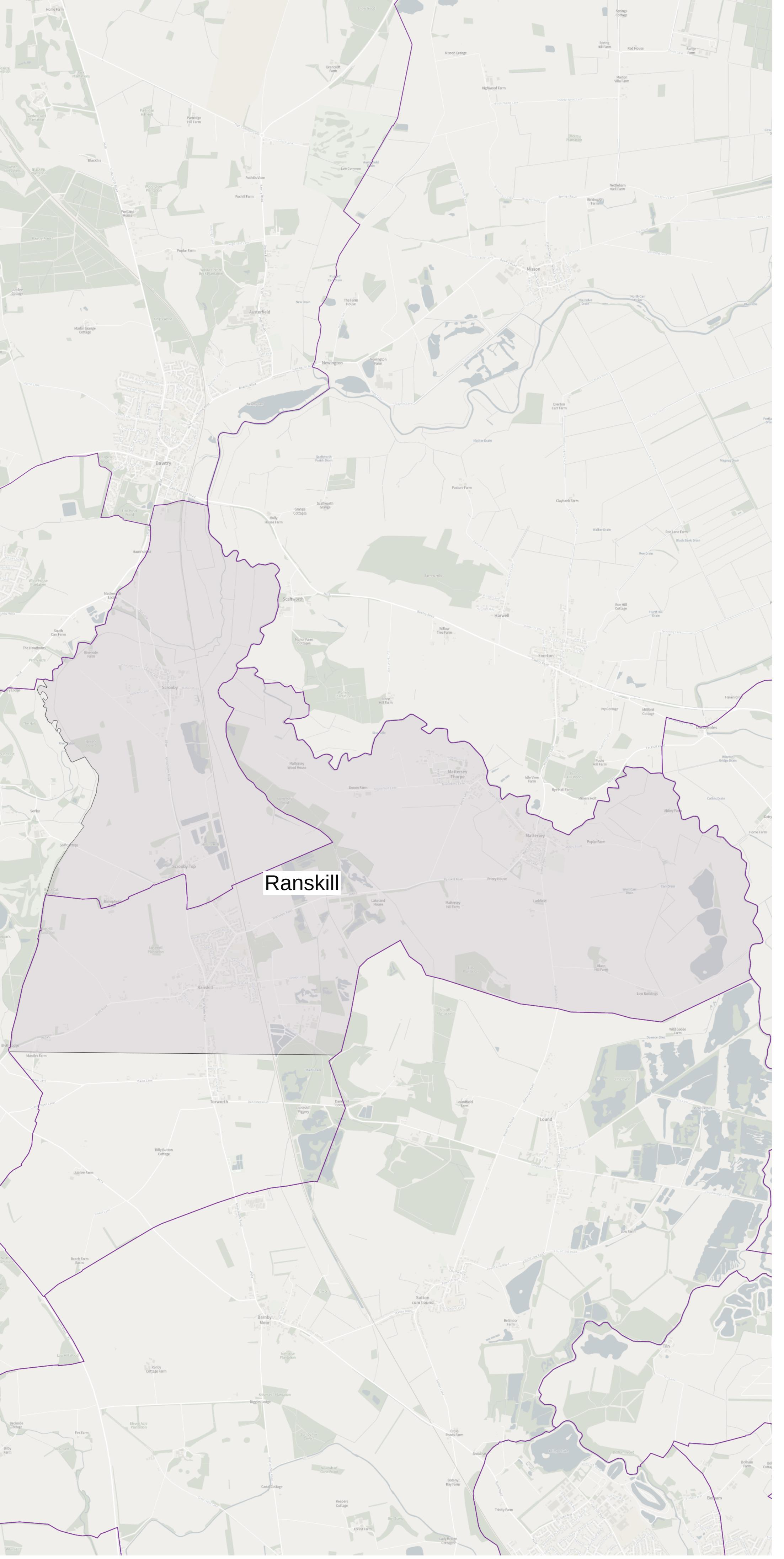
Electorate Target:

Date/Time 1819 - 2223
Submitted: 16/04/2024 12:39

Polling stations:

Misterton Methodist
Church Schoolroom, High
Street, Doncaster, DN10
4BU

Gertrude Morris Hall, Main Street, West Stockwith, Doncaster, DN10 4EY





Ranskill

Councillors: 1

Property count: 1168

Total Electorate: 2139

Electorate Status: Balanced

Electorate Target:

Date/Time 1819 - 2223

Submitted: 16/04/2024 12:39

Polling stations:

Scrooby Village Hall, Low Road, Scrooby, Doncaster, DN10 6AJ

Mattersey All Saints
Church Hall, Church Lane,
Mattersey, Doncaster,
DN10 5DU

St. Barnabas' Church,
Great North Road,
Ranskill, Retford, DN22
8NL

The Community House, 3
Cunningham Close,
Mattersey Thorpe,
Doncaster, DN10 5EN